

Chris Cawley Mike Morey Christopher Bender

# Town of Alta Parking

# **Topics Covered**

### What we've been doing so far:

- 1. Coordinated with USFS & UDOT
- 2. Reviewed Comparable Sites
- 3. Collected Survey Data



USFS & UDOT Coordination

### USFS & UDOT COORDINATION

### USFS

### Involvement:

- Owns most of the public parking in Alta
- All parking management requires a Special-use Permit

### What they need in a parking plan:

- Equity
- Preserve historical use



USFS & UDOT COORDINATION

### UDOT

### Involvement:

- Manage SR-210
- Plow snow in winter



### What they need in a parking plan:

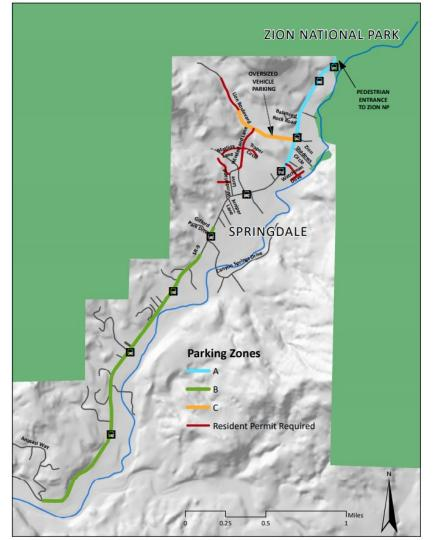
- Traffic operations preserved
- No impact to safety

Comparable Sites

### COMPARABLE SITES

### Springdale, Utah

- Visitors
  - Park in paid parking areas
  - Fees vary by location
- Residents
  - Allotted two permits
  - Permit parking is location restricted
- Employees
  - Assumed to park on-site or in residential permit areas



Fehr / Peers

COMPARABLE SITES

## Breckenridge, Colorado

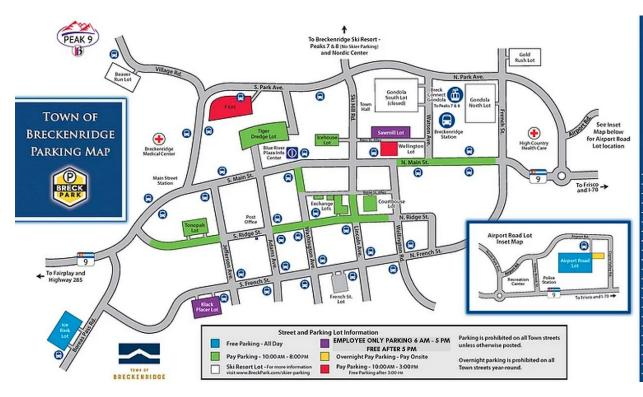
- Visitors
  - Park in paid parking areas
  - Fees vary by location and length of stay
- Residents
  - Location restricted permits
  - Must be approved by town hall
- Employees
  - Permits, assigned to a certain lot
  - Ski employees required to park in satellite lots and shuttle
  - Skiers required to park in Ski Area lot



# TOWN OF BRECKENRIDGE

COMPARABLE SITES

### Breckenridge, Colorado



### Pay by Phone Instructions

The Passport Parking app is available for Apple and Android phones and provides the most convenient way to park - pay - and be on your way. To start a parking session, you'll first need to find your zone number. Zone numbers are posted on signs on every block as well as on each meter. Below is a complete list of zone numbers for quick reference. Enter your license plate, length of stay, payment information and off you go. (See reverse side for additional Pay by Phone and Pay at the Moter information).


Zone #	Location
774	Ridge Street Zone 1 - 100N, 1005
775	Ridge Street Zone 2 - 2005 - 5005
776	Satellite Lot
779	F - Lot
780	North Main Street - 200N - 300N
781	Central Main Street - 100N, 100S
782	South Main Street - 2005 - 4005
783	Ice House Lot
784	Ski Hill Road
785	Lincoln Avenue
786	Ridge Street Alley
787	Adams Street
788	Washington Avenue
789	Courthouse Lot
790	Upper Exchange Lot
791	Lower Exchange Lot
792	Lower Exchange Outdoor Lot
793	Barney Ford Lot
794	Tonopah Lot
795	Wellington Lot
796	Tiger Dredge Lot

Preliminary Survey Data PRELIMINARY SURVEY DATA

# Early Takeaways

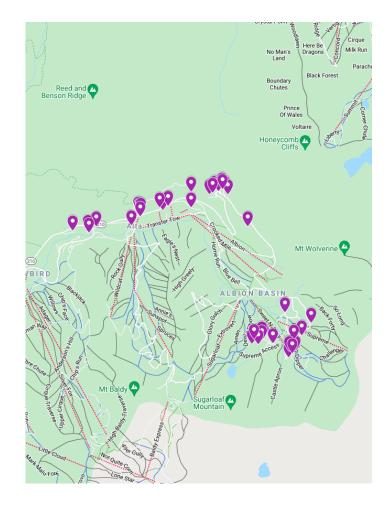
### Common themes in survey responses:

- Parking Demand vs Supply
- Lodge & Business Carpooling
- Residential Parking Concerns
  - Seasonal Parking Permits



# Next Steps

- Wrap-up data collection
- Draft parking permit plan
  - Coordination with vendors
  - Potential zones for some uses
  - Pricing & timing structure
  - Draft early public outreach tools
- Early TDM mitigation review



# Questions?